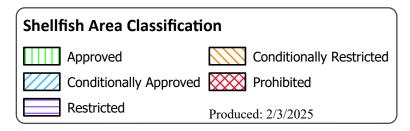
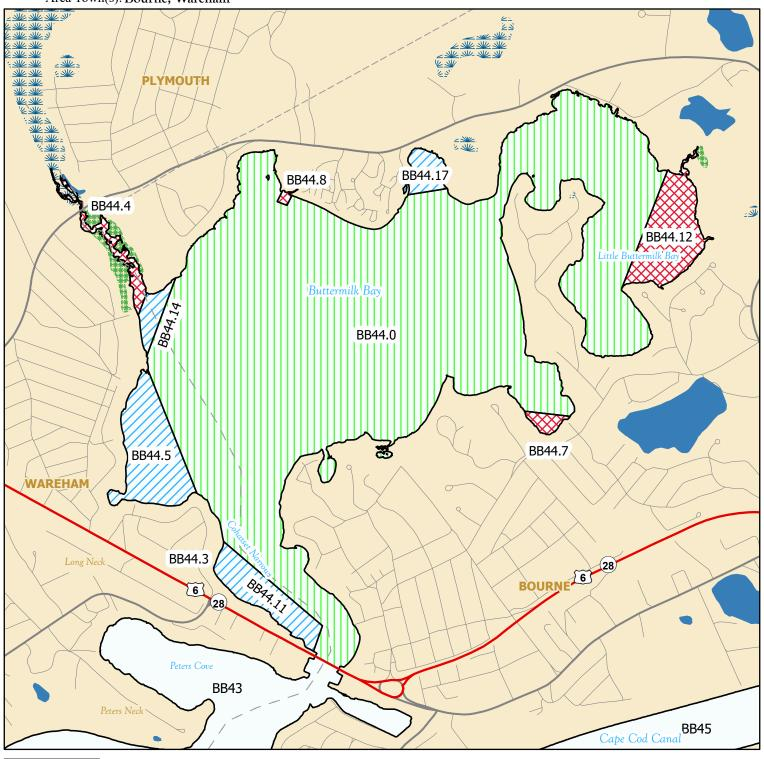
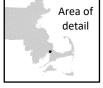


Growing Area Code: BB44

Area Name: Buttermilk Bay Area Town(s): Bourne, Wareham







This map depicts the MarineFisheries' sanitary classification of shellfish growing waters in accordance with the National Shellfish Sanitation Program. It does not indicate the current status, either "open" or "closed" to harvesting due to shellfish management or public health reasons. Always confirm the status with local authorities and/or MarineFisheries. Information on this map may be out-dated or otherwise incorrect, and should not be relied upon for legal purposes.

Marsh/Wetland Saltmarsh Pond/Lake/Reservoir

Town Boundaries Stream/Ditch/Canal

0 0.5 1 Miles